LUV USE ONLY

PLAN NUMBER

COUNCIL NAME:

EDITION

PS822774F

WYNDHAM CITY COUNCIL

LOCATION OF LAND

PARISH:

MAMBOURIN

TOWNSHIP:

7 SECTION:

CROWN ALLOTMENT:

CROWN PORTION:

1 (PART) AND 2 (PART)

TITLE REFERENCES:

VOL

LAST PLAN REFERENCE/S: PS825778F (LOT 1)

POSTAL ADDRESS: (At time of subdivision)

85-109 FARM ROAD WERRIBEE, 3030

FOL

MGA94 Co-ordinates

E 293 300

(of approx centre of land in plan)

N 5 801 000 **ZONE** 55

- 1	N	O	T	Α	T	10	N	S

VESTING OF ROADS AND/OR RESERVES					
IDENTIFIER	COUNCIL/BODY/PERSON				
RESERVE No.1 RESERVE No.2	WYNDHAM CITY COUNCIL WYNDHAM CITY COUNCIL				

LOTS 5 AND 7 TO 23 (BOTH INCLUSIVE) HAVE BEEN OMITTED FROM THIS

FOR RESTRICTION A AND B AFFECTING LOTS 1 TO 4 (BOTH INCLUSIVE), LOT 6 AND LOT 24 SEE SHEET 4.

NOTATIONS

DEPTH LIMITATION DOES NOT APPLY

STAGING This is/is not a staged subdivision.

Planning permit No.

SURVEY. THIS PLAN IS/IS NOT BASED ON SURVEY.

THIS SURVEY HAS BEEN CONNECTED TO PERMANENT MARKS No(s):

PM32, PM39, PM191 & PM192 (MAMBOURIN)

PROCLAIMED SURVEY AREA: THIS IS A SPEAR PLAN.

FARM ROAD 1A 1.473ha

6 Lots

EASEMENT INFORMATION

LEGEND A-Appurtenant Easement E-Encumbering Easement R-Encumbering Easement (Road)

Easement Reference	Purpose	Width (Metres)	Origin	Land Benefited/In Favour Of
E-1	SEWERAGE	SEE PLAN	THIS PLAN	CITY WEST WATER CORPORATION
E-2	WAY	SEE PLAN	THIS PLAN	WYNDHAM CITY COUNCIL
E-3	SEWERAGE	SEE PLAN	THIS PLAN	CITY WEST WATER CORPORATION
	WAY	SEE PLAN	THIS PLAN	WYNDHAM CITY COUNCIL



Member of the Surbana Jurong Group

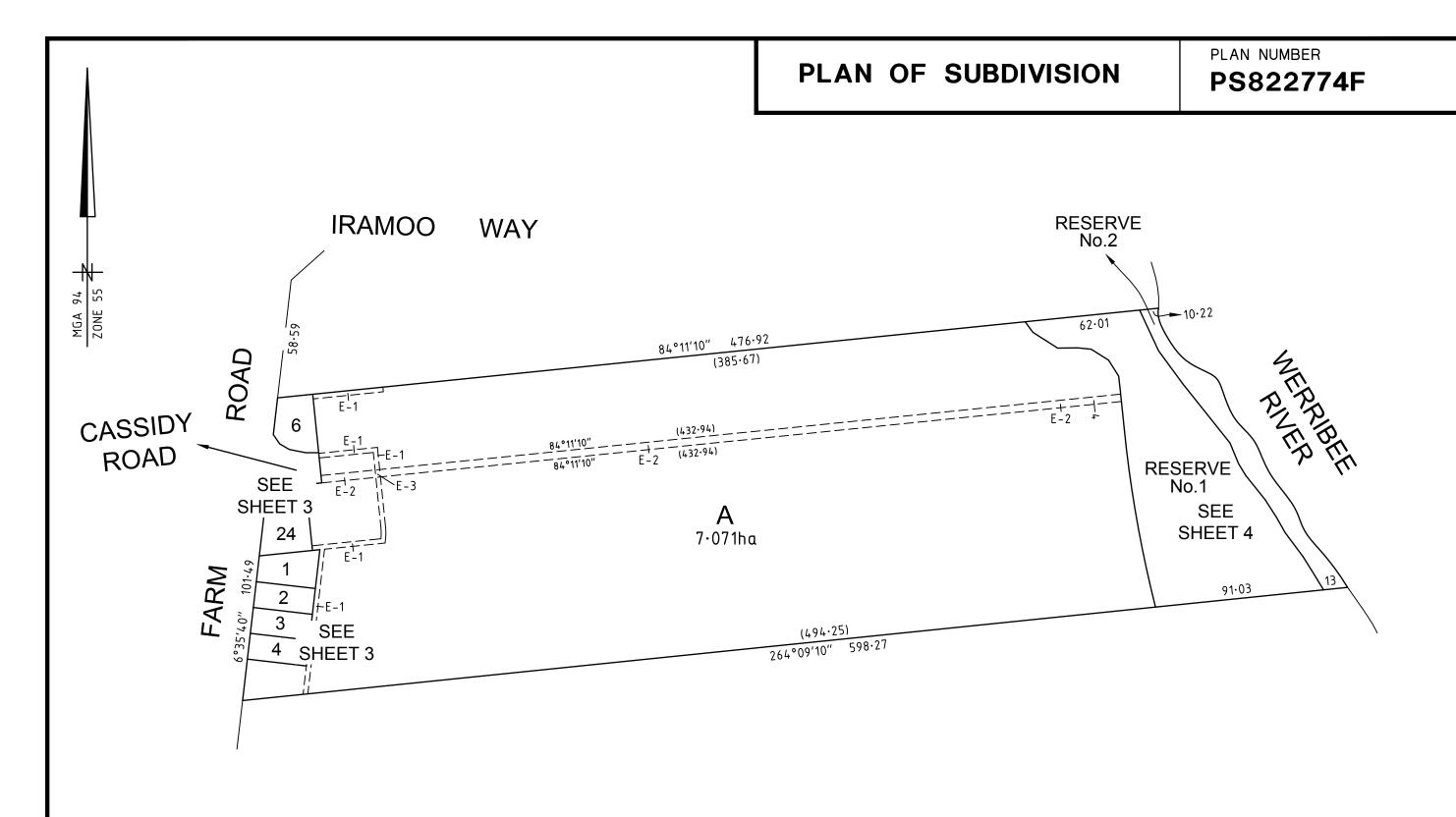
SURVEYOR REF: 2052s-01A

ORIGINAL SHEET SIZE: A3

SHEET 1 OF 5

ANTON WYATT

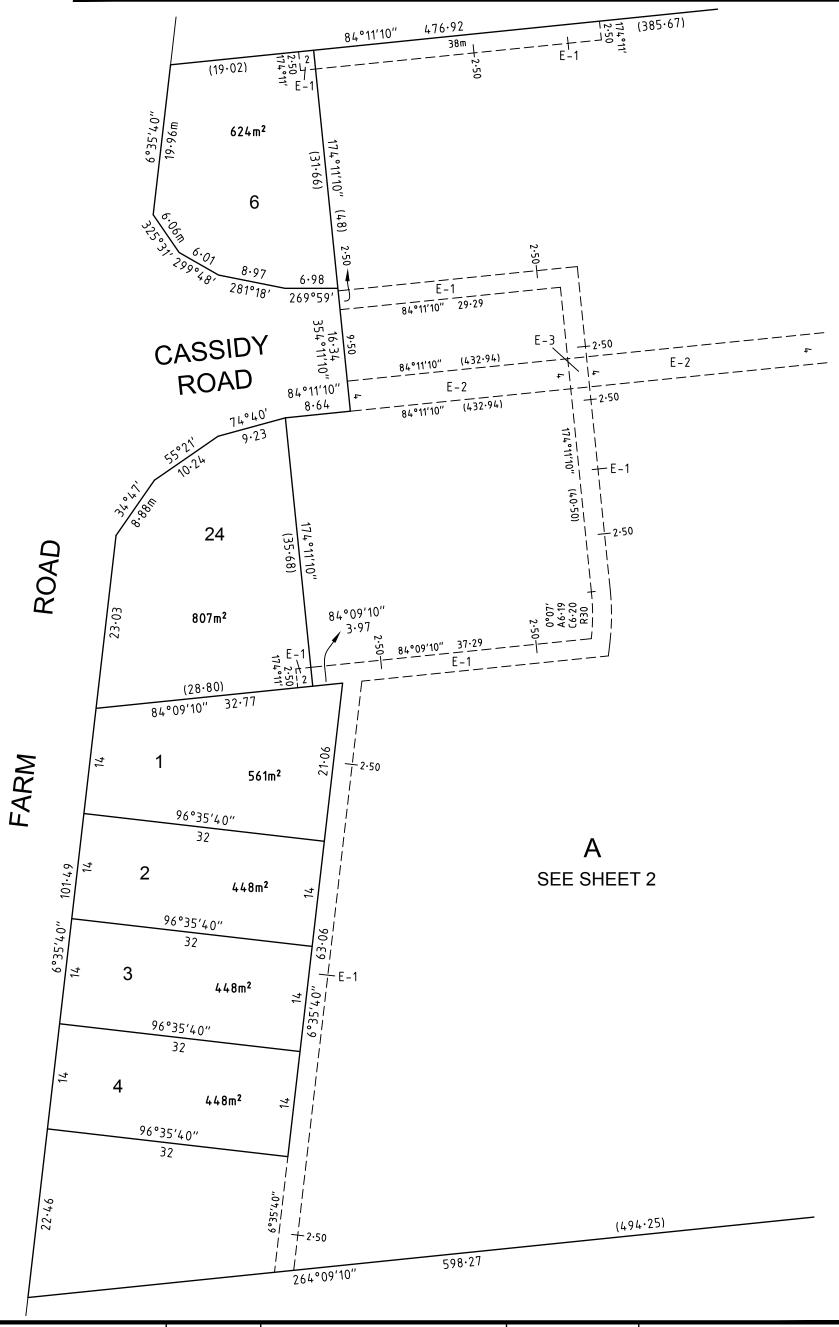
VERSION G



2052S-01A VER G.DWG SB/BC	SCALE 20 0 20 40 60 80 ORIGINAL SHEET 1:2000 LENGTHS ARE IN METRES SIZE A3
SIVIEC	ANTON WYATT VERSION G
Melbourne Survey T 9869 0813 REF 2052s-01A	

PLAN NUMBER

PS822774F



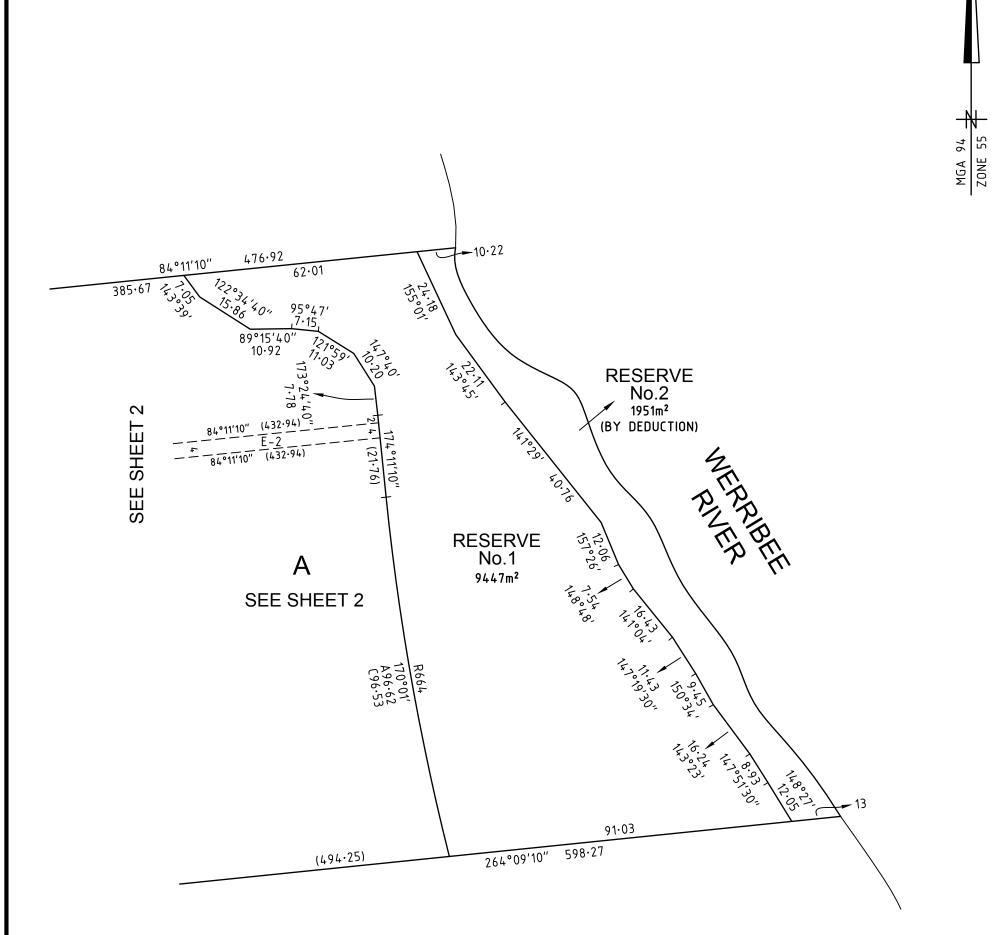


MGA 94 ZONE 55

SCALE 1:500	5 اسسا	0 LLLLL LENG	5 L GTHS AR	10 L E IN MET	15 L RES	20	ORIGINAL SIZE:	SHEET 3
ANTON W	YATT			VERSI	on G			

PLAN NUMBER

PS822774F



	2052S-01A VER G.DWG SB/BC
	VIEC
	REF 2052s-01A
Melbourne Survey T 9869 08	313 KLI 20325-01A

SCALE	10	0	10	20	30	40
1:1000	لبينيا					
1:1000		LENG	GTHS AR	E IN MET	RES	
	-					

PLAN NUMBER

PS822774F

CREATION OF RESTRICTION A

The following Restriction is to be created upon registration of Plan of Subdivision PS822774F by way of a restrictive covenant and as a restriction as defined in the Subdivision Act 1988.

Table of Land Burdened and Land Benefited:

BURDENED LOT No.	BENEFITING LOTS
1	2, 24
2	1, 3
3	2, 4
4	3
6	24
24	1

DESCRIPTION OF RESTRICTION

The registered proprietor or proprietors for the time being of any burdened lot on the Plan of Subdivision must not without the consent of the Responsible Authority build or allow to be built on the lot:

Memorandum of Common Provisions (MCP)

1. Any building other than a building which has been constructed and sited in accordance with the Memorandum of Common Provisions registered in Dealing No. AA and which Memorandum of Common Provisions is incorporated in this plan.

CREATION OF RESTRICTION B

The following restriction is to be created upon registration of Plan of Subdivision PS822774F by way of a restrictive covenant and as a restriction as defined in the Subdivision Act 1988.

Land to benefit: Lots 1 to 4 (Both Inclusive), Lot 6 & Lot 24

Lots to be burdened: Lots 1 to 4 (Both Inclusive), Lot 6 & Lot 24

DESCRIPTION OF RESTRICTION

The registered proprietor or proprietors for the time being of any burdened lot on this plan shall not:

Construct or allow to be constructed any more than one dwelling per lot.

20	52S-01A VER G.DWG SB/BC
	ACC
	/IEC
Melbourne Survey T 9869 081	, REF 2052s-01A
Melbourne ourvey 1 3003 001	J

)	SCALE	0 LENGTHS ARE IN METRES	ORIGINAL SHEET SIZE: A3	SHEET 5
	ANTON W	YATT VERSION G		